

Local Nature Recovery Strategies for Hampshire and the Isle of Wight

Coastal and Marine Workshop for the Solent

Priorities Habitats and Species

Nicky Court, Manager, Specialist Environmental Services and Hampshire Biodiversity Information Centre Hampshire County Council



Why do we need Local Nature Recovery Strategies?

England is one of the most nature-depleted countries in the world, ranking 228th out of 240 countries

Hampshire and the Isle of Wight are gifted with many important habitats; ancient woodlands, chalk streams, species-rich grasslands, heathland, and of course, many **coastal and marine habitats.**

And although priority habitats cover 21% of Hampshire and 15% of the Isle of Wight, many sites are in poor condition and fragmented, and so species continue to decline.





What are our overarching national environmental objectives?

The Government has set the following national targets*:

- 30% of land <u>and sea</u> being protected and managed for nature by 2030.
- 500,000 hectares of wildlife-rich habitat, outside of protected sites, to be restored or created by 2042
- The decline in species abundance to be halted by 2030, and then to increase by at least 10% to by 2042
- Improve water quality and availability reduce nitrogen (N), phosphorus (P) and sediment pollution from
 agriculture into the water environment by at least 40% by 2038
- Restore 75% of Sites of Special Scientific Interest to favourable condition by 2042
- Achieve Good Environmental Status for our seas
- Reduce the rates of introduction and establishment of invasive non-native species by at least 50%, by 2030

How will our Local Nature Recovery Strategies contribute to these objectives?

*Taken from Environment Plan 2021 and the Environmental Improvement Plan (2023)

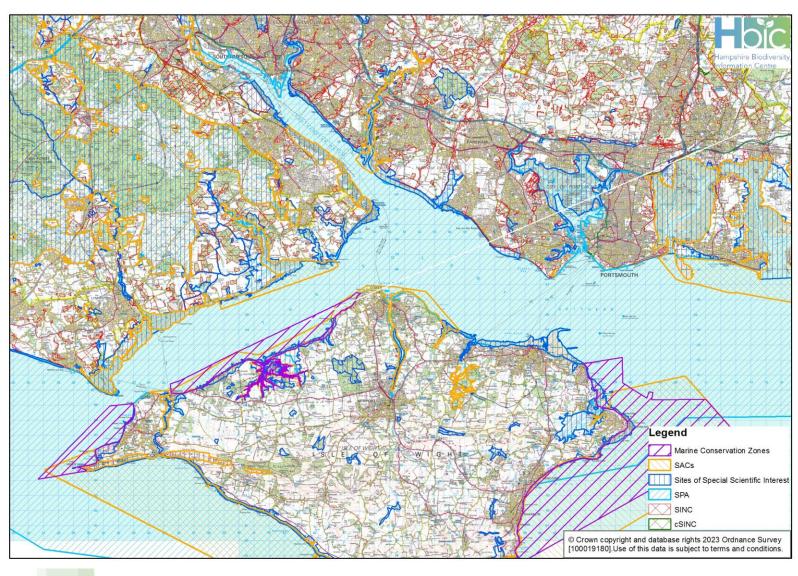








Designations across the Solent





Irreplaceable habitats

Only irreplaceable habitats can be mapped on the LNRS Local Habitat Map.

For coastal habitats only sand dune and <u>Spartina</u> saltmarsh can be mapped..

Irreplaceable marine habitats are still to be defined

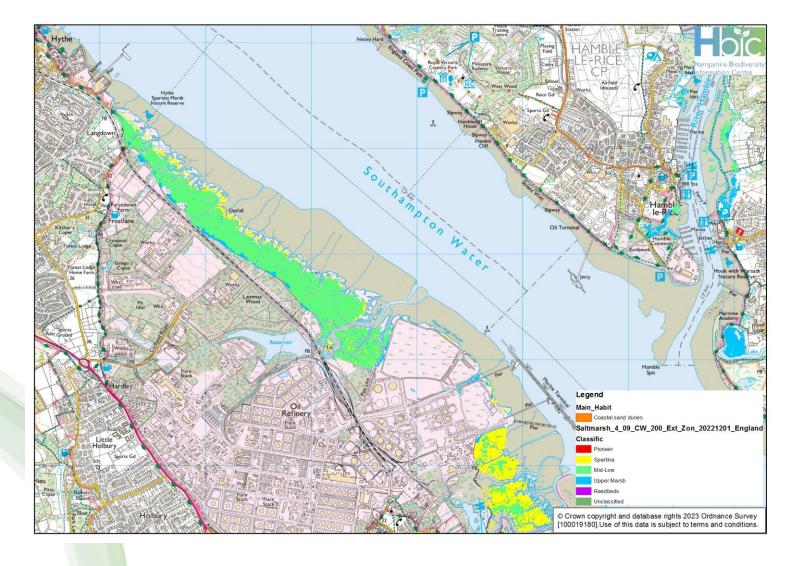








Spartina saltmarsh

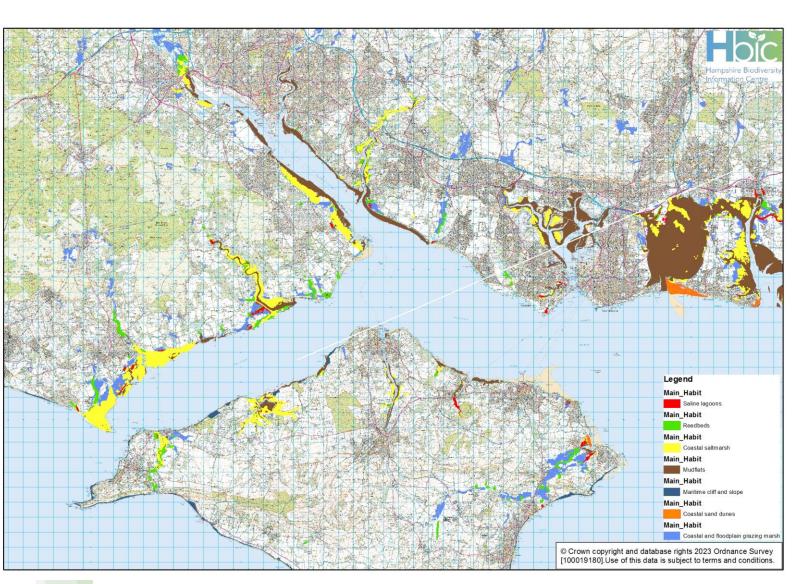








All Priority habitats within the 'terrestrial' coastal zone



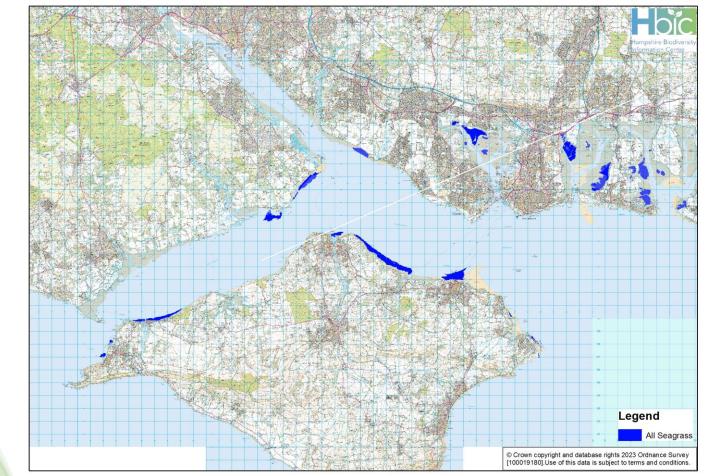


Seagrass beds are a UK Priority Habitat

In Scotland they are called a Priority Marine Feature

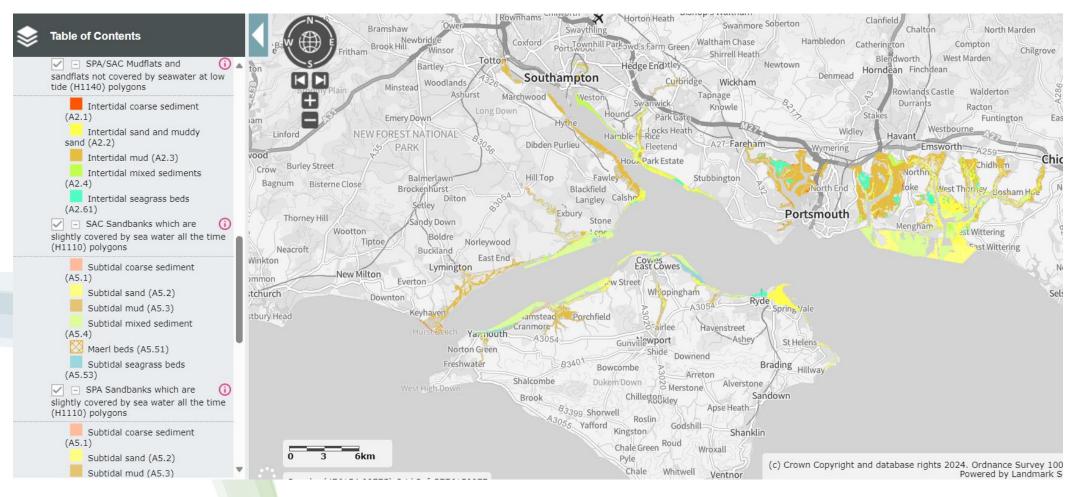
This map shows 'all years and all species".

The data can be split by year and by species



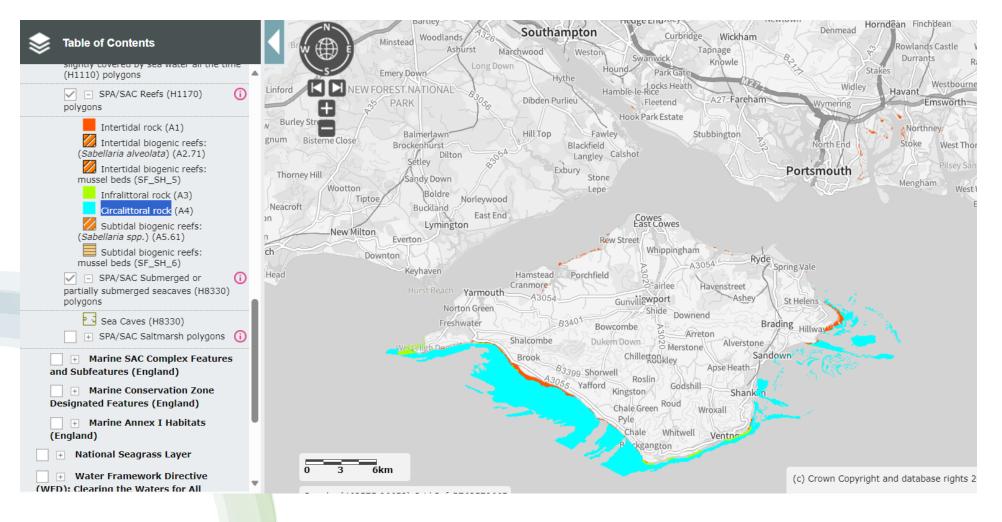


SPA/SAC Supporting intertidal and subtidal features – mudflats and sandbanks





SPA/SAC Supporting intertidal and subtidal features - reefs



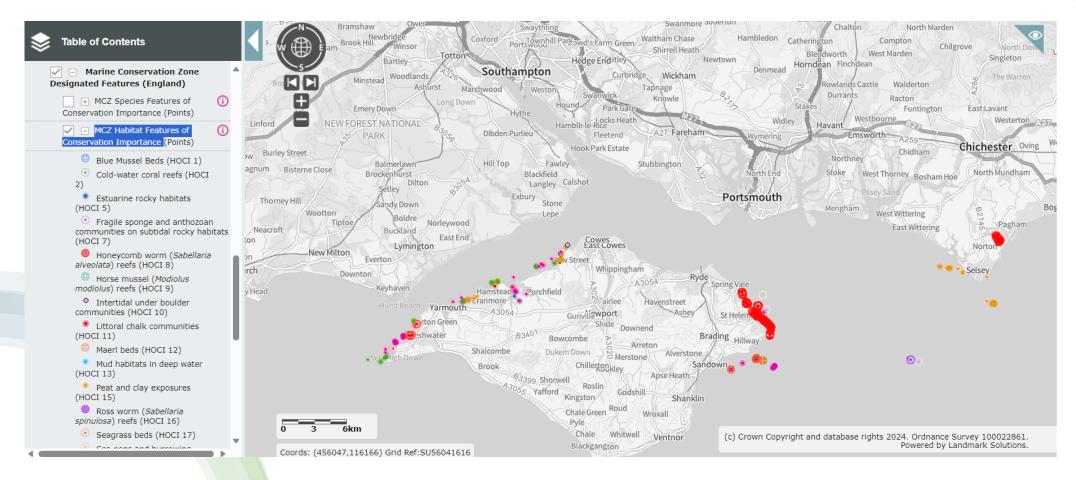


Marine SAC Complex Features and Sub features





Marine Conservation Zone Habitat Features of Conservation Importance





Wader and Brent Geese Strategy Sites





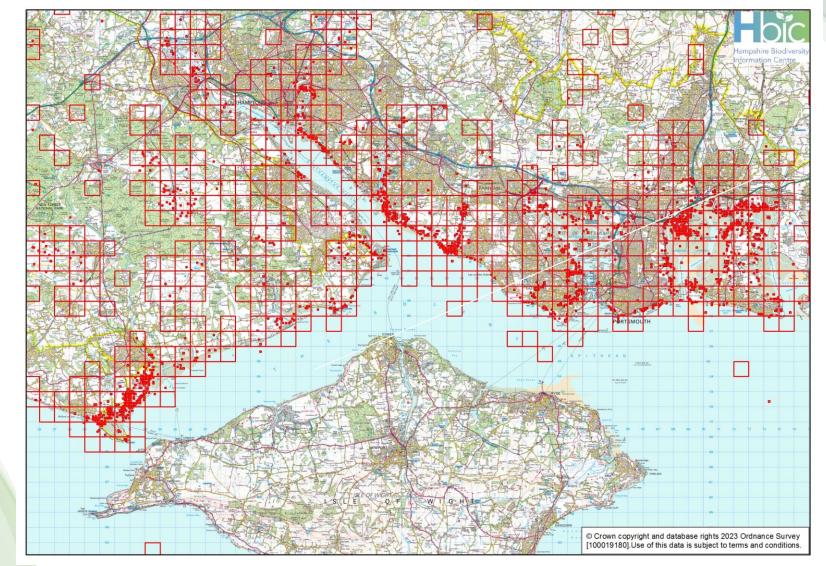




SPA Bird Records

Bar-tailed godwit Non-breeding Black-tailed godwit Non-breeding Common tern Breeding Curlew Non-breeding Dark-bellied brent goose Non-breeding Dunlin Non-breeding Grey plover Non-breeding Little tern Breeding Mediterranean gull Breeding Pintail Non-breeding Red-breasted merganser Non-breeding Redshank Non-breeding Ringed plover Non-breeding Roseate tern Breeding Sanderling Non-breeding Sandwich tern Breeding Shelduck Non-breeding Shoveler Non-breeding Teal Non-breeding Turnstone Non-breeding Wigeon Non-breeding

205,000 records





Other Solent Priority Species

Atlantic Salmon Brown/sea trout Bullhead Lamprey (river, sea and brook all in Solent) European Eel Native Oysters Stalked jellyfish Short snouted seahorse Long snouted seahorse Lagoon sandworm Tentacled lagoon worm Peacock's Tail algae Sabellaria sp.

Crown copyright and database rights 2023 Ordnance Survey

European Eel (HBIC)

000 191 SOLUse of this data is subject to terms and cond